SPECIFICATIONS

	GNSS Performance
Channels	1760
GPS	L1C/A, L2P, L1C, L2C, L5
GLONASS	G1, G2, G3
BeiDou	B1I, B2I, B3I, B1C, B2a, B2b
Galileo	E1, E5b, E5a, E6, E5AltBoc*
QZSS	L1C/A, L5, L1C, L2
SBAS	L1, L5
IRNSS	L5*
L-Band*	B2b
	Positioning Assuracy

	Positioning Accuracy
Code Differential	Horizontal: ±0.25m+1ppm
GNSS Positioning	Vertical: ±0.50+1ppm
SBAS Positioning	Typically<5m 3DRMS
High Precision Static	Horizontal: ±3mm+0.1ppm
	Vertical: ±3.5mm+0.4ppm
Fast Static and Static	Horizontal: ±2.5mm+0.5ppm
	Vertical: ±5mm+0.5ppm
Post Processing	Horizontal: ±8mm+1ppm
Kinematic (PPK)	Vertical: ±15mm+1ppm
Real Time Kinematic	Horizontal: ±5mm+0.5ppm
(RTK)	Vertical: ±10mm+0.5ppm
Network RTK	Horizontal: ±5mm+0.5ppm
(VRS, FKP, MAC)	Vertical: ±10mm+0.5ppm
RTK Initialization	Time 2-8s, reliability >99.99%
Positioning Rate	1Hz-20Hz
Inertial Measurement	Tilt Angle: up to 60 degrees
	Accuracy: down to 2cm
	(Typically less than 10mm+0.7mm/°tilt)

	Data Formats
Positioning Data	NMEA 0183, PSIC, PJK, Binary Code
Differential Correction	RTCM 2.1, RTCM 2.3, RTCM 3.0,
	RTCM 3.1, RTCM 3.2,CMR,CMR+
Static	STH, Rinex 2, Rinex 3
Network	Supported VRS, FKP, MAC, Ntrip
	Operation Mode
Base	Base Internal Radio\ Base Network\
	Base External Radio\ Base WIFI
Povor	Pover LIHE Pover Network Pover Blueton

Static\ PPK

	UHF Radio Chracteristics
TX\RX	Transmitting and Receiving
Frequency Range	410-470MHz
Protocols	Farlink\ Trimtalk\ SOUTH(KOLIDA)
Channels	60 channels for Farlink protocol
	120 channels for other protocols

	120 channels for other protocols
	Hardware
Size	156mm*78mm
Weight	1.3kg (dual batteries included)
Data Storage	8GB SSD internal storage
	Support external USB storage (up to 32 GB)
	Automatic cycle storage
	Changeable record interval
	Up to 20Hz raw data collection
Communication	4 Indicator lights
	1 Button
	1 Type C USB port 1 5-PIN LEMO external power port
	1 UHF antenna port
	1 Micro SIM card slot
	Linux OS
	WEB UI
	WIFI: 802.11 b/g/n standard
	Bluetooth 4.2 standard and Bluetooth 2.1+EDR
	Network: 4G LTE\3G WCDMA\2G GSM
	NFC
	Supported USB, FTP, HTTP data communication
Voice Guide	Intelligent voice technology provides status
	indication and operation guide
	Chinese, English, Korean, Russian, Portuguese,
	Spanish, Turkish and user define
Environment	Operating: -30°C to +70°C
	Storage: -40°C to +80°C
Humidity	100% condensation
Ingress Protection	IP68 waterproof, sealed against sand and dust
Shock	Survive 2m pole drop on concrete
	Power
Battery	7.2V, 3400mAh battery, two units, hot swappable
Battery Life	Base up to 10 hours

Rover up to 15 - 20 hours

Static up to 20 hours Power Bank Supported

FIELD SOFTWARE

Static







K Survey Field

Field Genius

USB recharge

K LIDA Professional's Choice

GUANGDONG KOLIDA INSTRUMENT CO., LTD.

Add: 7/F, South Geo-information Industrial Park, No.39 Si Cheng Road, Tian He IBD, Guangzhou 510663, China Tel: +86-20-22139033 Fax: +86-20-22139032

Email: export@kolidainstrument.com market@kolidainstrument.com

http://www.kolidainstrument.com



K7X

The Power to Be Your Best



- * 1760 GNSS channels, best-in-class signal tracking capability
- * GPS + GLONASS + BDS + GALILEO + QZSS
- * Centimeter level correction data through L-band
- * 1 watt Farlink radio, up to 8-10 km working range
- * Inertial Measurement up to 60° tilt angle down to 2cm accuracy
- * Dual battery hot-swappable, Up to 20 hours working



Craftsmanship and Quality, The Power To Be Your Best.




Quality Materials & State-Of-Art Features

Add them together, Multiply their power.

A brand new powerful UHF radio. An inertial measurement sensor so responsive and more accurate. The world's leading GNSS chip. Exceptional durability. And a huge leap in battery life.

K7X, the power to be your best.



Top Cap and Seal Ring

Long service life, Enhanced signal reception.

The top cap of K7X is made of PBT + PC materials, which provides a good performance of fire prevention, anti-deformation. GNSS signal will be received evenly from all directions.

A silicone seal ring is placed overhead to extend the service life. It withstands high temperature, resists wear and corrosion. The diamond shape texture prevents the receiver from falling off on your hands.



Bodywork and Colorful Indicator Light

The extraordinary robustness you can rely on.

The robust bodywork is made of magnesium alloy AZ91D, which offers high strength, excellent heat dissipation. A metallic paint surface treatment has been applied to the lower part of K7X, to prevent the receiver from scratching, collision, rustiness

The four-color indicator lights of K7X offer high brightness, is easy to identify in both day and night.



Power System You Can Relay On

Safe-lock, Hot Swap, Up to 20 hours working.

The power consumption of K7X maybe is the least in its class. Two batteries can provide up to 20 hours working time when it runs as a rover. K7X also can be recharged by external power source via Type-C port.

A reinforced battery compartment has been designed for K7X, each compartment has a hinged seal door with rotary switch, totally prevent the "drop off".

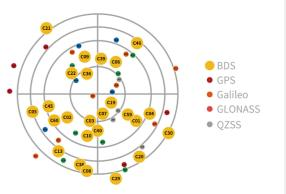
The Only Thing That Changed Is Everything.

1760 channels

Capture satellites As many as possible

In a period of time, some GNSS satellites disappear from horizon and new satellites appear. Bigger number of satellites a GNSS receiver tracks at a time, better accuracy the GNSS can calculate. To quickly capture the new satellites that appear in the sky, GNSS receiver must reserve a big number of channels.

K7X is capable to track signal from 5 satellite constellations (GPS, Glonass, Beidou, Galileo, QZSS), process signal of up to 16 frequencies. When compared to traditional GNSS RTK, K7X's accuracy is higher, get fixed solution faster, the working performance in forest and city center is better.




Farlink Radio

Transmit mass data Small power consumption

When GNSS receiver is using signal of bigger number of satellites, the data amount to send and receive by UHF radio increased greatly. The traditional radio protocol is unable to meet the demand. Farlink technology is developed to send large number of data and avoid data loss.

Farlink technology improves the signal-catching sensitivity from -110db to -117db, so K7X can catch the very weak signal from a base station far way.



The 3rd generation IMU

Faster initialization More accurate data output

KOLIDA's 3rd generation Inertial Measurement Sensor "M8" is able to realize the real-time output of accurate tilt measurement data under high tilt angle and high dynamic attitude.

- 200 Hz high frequency calculation, faster initialization speed
- Calibration free, immune to the effect of earth magnetic field
- · Coordinate double-check before output, result is more accurate
- Tilt angle is up to 60°, accuracy is down to 2cm



kFill

Save the RTK/ CORS Signal Loss

KOLIDA kFill technology is able to provide a 5 minutes sustainable high accuracy service during temporary RTK or CORS signal coverage outages. After RTK and CORS signal recovers, receiver will switch to real-time corrections seamlessly.

